





QUICK FACTS

2016

208,340

LAND & TRAILS	
Number of County Parks	43
Total Acres of County Parkland ^(a) (excl. easements)	16,788
LAND ACRES WATER ACRES 814	15,974
New Acres Acquired in 2016	231
MILES OF TRAILS	138
EASY 25 MODERATE CHALLENGING 8	74
RECREATION PROGRAMS	
Number of Programs Offered	6,027
PROGRAM ATTENDANCE	91,592
Personnel	
FULL-TIME STAFF	329
Hourly/Part-time Staff (Seasonal)	321
Program Staff/Instructors	342
Volunteers	997
Total Volunteer Hours	23,294
Golf	
Total Number of Golf Courses	8

Special Events, Races & Other Park Uses ⁽⁵⁾	84
Horse and Dog Shows	35
WEDDINGS	29
VISITS TO INDIVIDUAL	Parks ^(c)
Bayshore Waterfront Park	212,596
Bel-Aire, 18-hole course	22,464
Bel-Aire, 9-hole course	10,373
CLAYTON PARK	29,321
Charleston Springs Golf Course	51,651
DEEP CUT GARDENS	107,181
Dorbrook Recreation Area	577,276
East Freehold Showgrounds	82,345
Fisherman's Cove	55,771
Hartshorne Woods Park	261,307
HENRY HUDSON TRAIL	202,225
HISTORIC LONGSTREET FARM	108,039
HISTORIC WALNFORD	13,426
HOLMDEL PARK	974,546
HOMINY HILL GOLF COURSE	36,664
Howell Park Golf Course	32,458
Huber Woods Park	103,150
Manasquan Reservoir	1,147,445
Monmouth Cove Marina	36,799
MOUNT MITCHILL SCENIC OVERLOOK	185,282
Perrineville Lake Park	15,143
Pine Brook Golf Course	19,885
Seven Presidents Oceanfront Park	715,993
Shark River Golf Course	34,845
Shark River Park	110,130
TATUM PARK	134,268
THOMPSON PARK	774,289
TURKEY SWAMP PARK	257,333
Union Transportation Trail	21,594
Wolf Hill Recreation Area	252,759
ТОТА	L 6,586,558 ^(c)

FACILITY RENTALS

308

4,094

289

PICNIC SHELTERS, PAVILION & TENT RENTALS

SPECIAL EVENITS RACES & OTHER PARK LISES(b)

CAMPSITE RENTALS (NIGHTS)

CABIN RENTALS (PERMITS)

^(a)This represents about 6% of Monmouth County's total acreage 301,804

Total Rounds Played

Cover Photos: (clockwise) Crosswicks Creek Park, Union Transportation Trail (during construction), Clayton Park

^(b)Includes temporary use occupancy, cross-country races and fishing tournaments ^(c)County Population is 628,715 (Monmouth County Planning Board estimate)



The Monmouth County map has a unique shape with the westernmost section forming a distinct 'pandhandle' comprised of Allentown, Upper Freehold, Roosevelt and Millstone townships. This area is different than other parts of the county owing to its farming history, rural character and noticeably sparser population (the 'panhandle' makes up 20% of the county's land area, and contains 3% of the population).

When people from other parts of the county visit for the first time, they say things like "It's so peaceful here" and "This doesn't look anything like the rest of the county." The absence of traffic and commercial buildings as you drive alongside miles of wide open fields offers a quiet counter-point to the more developed parts of the county.

The unique scenic landscape of western Monmouth is now well-reflected in the county's open space inventory. The Park System's largest golf course at **Charleston Springs** and the preserved mill village at **Historic Walnford** are both located in this region, and more than half of parkland preserved in the last decade has been in the county's western-most parks at **Crosswicks Creek**, **Clayton**, **Perrineville Lake** and the **Union Transportation Trail**. As a result, western Monmouth County's recreational opportunities are growing while the area's most important natural and historic resources are protected.

This year's Annual Report opens with a review of the county parks located in western Monmouth County, followed by a summary of park accomplishments, visitation, and land acquisitions. The report closes with highlights from our park partners, and the financial report for 2016.





RECREATION AND RESOURCES


OF MONMOUTH COUNTY'S WESTERN PARKS

Located in an area still heavily populated by horse farms, the agricultural and equestrian "roots" of **Perrineville Lake Park** are evident. The first parcel was acquired in 1999, and during the next 15+ years, the park grew as large tracts of former farmland were added. At 1,237 acres, it is now among the largest open spaces in Monmouth County and is our 3rd largest park. Characterized by younger forests, just decades old having grown in on former farmland, the park contains 5 miles of multi-use trails (established with support from the Millstone Trailblazers) and a manmade, 16-acre lake at the center provides a quiet site for fishing and boating.





Land acquisition began along Crosswicks Creek in 1985 with the 36-acre donation of the beautiful property and buildings at **Historic Walnford**, and continued with efforts by the county's farmland preservation program using agricultural and scenic easements, fee simple purchases and land exchanges with assistance from the Monmouth Conservation Foundation and state Green Acres Funds. At 2,277 acres, **Crosswicks Creek Park** protects a major county waterway and adjacent fields, stream valleys and forests, while also linking to and protecting nearby parkland and sites of historic and archaeological value.






Founded in 1979, the 450-acre **Clayton Park** is one of the region's older parks, featuring a core of original old-growth or "century" forest (preserved by farmers for firewood). The park has eight miles of deeply wooded trails with gorgeous stands of mature ash, beech, oak and poplar and an abundance of wildflowers early each spring. Positioned alongside Doctors Creek, there are trailside waterways and a scenic fishing pond. Clayton Park also contains some relatively hilly terrain for this area, which makes it a favorite destination for hikers and mountain bikers.





Built along a former rail line, the natural surface **Union Transportation Trail (UTT)** is the result of a long-term lease between the Park System and JCP&L, allowing the land to be developed for recreational use. With its final section opening in 2016, the UTT now stretches uninterrupted across the western corner of the county. The trail starts at Monmouth County's northern border with Mercer County at Assunpink Wildlife Management Area and travels south through farmland and rural countryside, ending at the border with Ocean County. Notably, the UTT features II bridges over the region's many streams and creeks including two classic railroad trestles over Lahaway Creek and Doctors Creek.





PARK IMPROVEMENTS & NEW FACILITIES





Hartshorne Woods Park

This large park has new facilities underway at:

- Claypit Creek Trail and Road Crossing: A new 0.6-mile trail and boardwalk at this picturesque outpost now leads to a crossing at Hartshorne Road into the main trail system of the park.
- Battery Lewis Exhibits at Rocky Point: Recent renovations to the battery interior and gun emplacement bring this site's military exhibits one step closer to completion.
- **Portland Place Renovations:** This former waterfront estate has been converted into a museum and will soon join our growing inventory of waterfront park sites, this one with spectacular views.





Dorbrook Recreation Area Pool Building & Sprayground

Renovations to the pool building (swim lessons) and Sprayground completed last year will each benefit thousands of participants each summer.





Holmdel Park Forest Edge Restrooms Renovations to the building and bathrooms were completed in 2016.







Thompson Park Estate Grounds
A series of beautiful brick walkways were installed around the Visitor Center, the paved trail was re-routed away from the highway, and the nearby Old Orchard Parking Lot was renovated.



Deep Cut Gardens Picnic Grove and Viewshed

Picnic tables were installed in the quiet, wooded eastern edge of the park and clearing invasive trees nearby opened the view to the rose parterre.





Shark River Park Bridge/Embankment Repair

Improving this water crossing helped stabilize an ongoing erosion problem. Plus, a new storage shed at the Shelter Building offers greater flexibility for this site's popular archaeology programs.

PROGRAMS, EVENTS & ACTIVITIES



Our Therapeutic Recreation

Programs continue expanding to accommodate changing needs of our county residents with disabilities. This includes expanding our popular evening/ weekend outings for teens, providing inclusion coaches so all children and adults can attend park programs, and modifying adult day care services this year to meet new state funding requirements for individuals with special needs.



Free, nature "Drop In" programs are growing in popularity; there are now 10 options for park visitors to enjoy: Roving Naturalist, Casual Birder, Butterfly Walks, EnviroQuest and Earth Day (parkwide), Nature Lectures and Seining (Bayshore Waterfront Park), Story Hours (Deep Cut), Seashore Scientists (Seven Presidents), and Tidal Tuesdays (Fisherman's Cove).

PARKS ACCOMPLISHMENTS



Record-breaking attendance was seen at Dorbrook Recreation Area's **Eco-Elephant Flea Market** when more than 100 vendors showed up to sell their items in a beautiful, park setting. Owing to good weather and a superb line-up of activities for the whole family (including the new Golf-rilla activity), Thompson Park Day topped 14,000 visitors for the first time last fall.



Fort Monmouth Recreation Area is fast becoming a year-round hub for local activities offering pool passes during summer and pickleball and **volleyball leagues** in the gym during winter. Several new general programs were added to the Outdoor Adventures line-up in 2016 including scuba, Twilight Biking, and Paws on the Trail hikes for pet-owners.

2016



As a coastal county, it's no surprise that water-based activities such as kayaking and **paddleboarding** are popular. Classes are now offered at multiple park sites with water access, including the recently acquired Swimming River Park.



Water-themed programs are also popular, especially when they tie into local folklore or a TV event, like the **Shark Week for Young Artists** camp, featuring shark-related activities such as paintings, sculptures and attire.

The Park System added 231 acres to seven park properties in 2016. Highlights include seven historic acres at Clayton Park in Upper Freehold containing the former Imlaystown Elementary School (now a new Activity Center, pictured right); 119 acres at the southernmost section of Crosswicks Creek Park near the Monmouth-Ocean County border; and 69 acres in the heart of Perrineville Lake Park. The Park System now owns/manages 16,788 acres at 43 park sites and golf courses across Monmouth County.

LA ACQUI

 \mathcal{I}

NEW PARK ACRES			
Clayton Park	7	Metedeconk River Greenway	21
Crosswicks Creek Park	119	Perrineville Lake Park	69
Freneau Woods Park	3	Turkey Swamp Park	3
Manasquan River Greenway	9	,	
		Land Additions	231
		Easements	9
		TOTAL	240

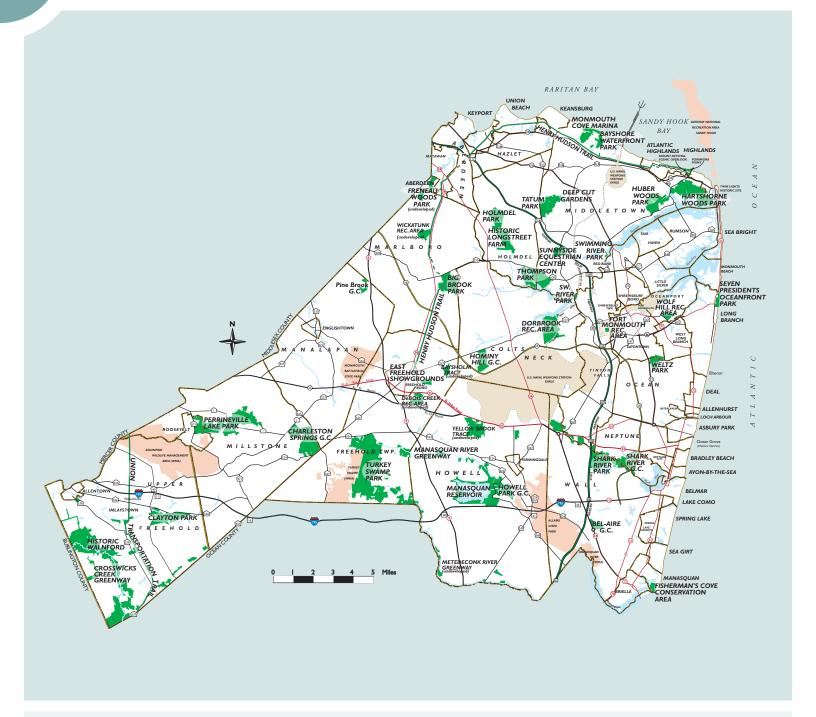
		TIES & ACREAGE	453
Bayshore Waterfront Park	228	Manasquan River Greenway	453
Bel-Aire Golf Course	114	Monmouth Cove Marina	
Big Brook Park	432	Mount Mitchill Scenic Overlook	12
Charleston Springs Golf Course	781	Perrineville Lake Park	1,237
Clayton Park	450	Pine Brook Golf Course	61
Crosswicks Creek Park	2,277	Seven Presidents Oceanfront Park	38
Deep Cut Gardens	54	Shark River Golf Course	176
Dorbrook Recreation Area	535	Shark River Park	988
Durand Tract (leased to Freehold Twp.)	94	Sunnyside Equestrian Center	136
East Freehold Showgrounds	81	Swimming River Park & Greenway	16
Fisherman's Cove Conservation Area	55	Tatum Park	366
Fort Monmouth Recreation Area	6	Thompson Park	667
Freneau Woods Park	158	Turkey Swamp Park	2,266
Hartshorne Woods Park	794	Union Transportation Trail (UTT)	44
Henry Hudson Trail (HHT)	111	Weltz Park	169
Historic Longstreet Farm	9	Wickatunk Recreation Area	71
Historic Walnford	36	Wolf Hill Recreation Area	92
Holmdel Park	566	Undeveloped Sites	
Hominy Hill Golf Course	262	Baysholm Tract	71
Howell Park Golf Course	311	DeBois Creek Recreation Area	165
Huber Woods Park	375	Metedeconk River Greenway	444
Manasquan Reservoir	1,208	Yellow Brook Tract	369
		Total Acres Owned and/or Managed by the Park System Easements	16,788 ^(a) 2,771 ^(b)
		TOTAL ACRES	19,559

ND SITIO<u>N</u>

16

Another nine acres of open space were protected as easements, which have reached a total of 2,771 acres (NOT shown on map). Combined, Monmouth County's open space inventory now contains 19,559 acres.





⁽a) This number includes 1,052 acres at the Manasquan Reservoir owned by the NJ Water Supply Authority and leased to the Park System for perpetual use, 83 acres of the HHT owned by the county and leased to the Park System, and 6 acres at Fort Monmouth leased to the Park System from the US Army through the Fort Monmouth Economical Revitalization Authority (FMERA).

⁽b) This number includes 103 acres of HHT under 20 year lease from NJ Transit as an easement, and 64 acres of UTT under permanent easement from JCP&L as a right of way. These are currently managed as park property.

PARK PARTNERS

2016



This year, 997 volunteers contributed 23,294 hours of service in 1,461 different roles across the parks. The therapeutic riding program at Sunnyside Equestrian Center remains the largest volunteer area, followed by assisting our staff at programs and camps. The talented garden/pruning team logs many hours keeping our manicured park areas looking beautiful, and volunteers also work hard to maintain the trails, clean the beaches, staff our special events, provide administrative support, interpret our sites, greet park visitors, and protect endangered birds. Here are the special individuals and groups who gave 40+ hours of time to these efforts in 2016.

100+ HOURS

Werner Aehlich Andrew Antoniolli Alyssa Austin Joan Berg Paige Biebel Janice Blake Christine Bremseth Janet Breslin Mary Byrne Anne Caruso Hanna Ceppaluni Shayna Cohen Louise DelCollo Harvey Evans Barbara Finazzo Carol Fornwald Harden Fowler Kathleen Freeman James Gault James Henry Amanda Hintelmann Nadi Karacay Linda Lawton Gerry Lingner Ulrike Lirosi Lois Lyons Ralph Maratea Kelly Meade Richard Merker Catherine Merker Bonnie Muir Eileen Murphy Les Neiman Frank Nofi Alex Osnato Linda Rovder Walter Salzmann Brea Saunders Eleanor Swanson Barbara Venanzini

40-99 HOURS

Jodee Anderson

Catherine Bannon

lane Banahan

Paula Belem

Denise Bixby

Pamela Bluish

Sara Bonardi

Sandy Burn

Amanda Bossert

Stephanie Camp

Monica Cantor

Barbara Carroll

Elizabeth Clarke

Kathleen Culver

Cody Dalton

Denise Day

Bethany Darby

Judy Curry-Phipps

Radhamani Davanidhi

Darlene Debarba

Emma DeSantis

Barbara Duggan

Debbie Elsinger

Kathleen Evans

Cheryl Fulmer

Trevor Golusinski

Cheryl Greenfield

Angelo Grimaldi

Dolores Grimaldi

Donna Hansen

Susan Henschel

Hope Hershman

Catherine Holler

Lucy Hopkinson

Mary Kardauskas

Laura Kavanagh

Roberta Kilduff

Kristen Kircher

Sherry Kosberg

Michael Kranis

Arthur Lackner

Belen Lacosta Katie Lasko

Brooke Lichter Elizabeth Lilleston

Maya Konefal

Karen Kacani

Katie Kalfayan

Kathleen Harbort

Ruth Gariepy

Loma Gault

Erin Gross

Judy Hands

Liz Hespe

Helen Cole

Mitchell Bundschuh

Jeanette Lingelbach Daniel Lingelbach Joy Malysko Gayle Mancari Nicholas Marrero Danielle Martinez Susan Mazur Alice McCaddin Elaine McColgan Emily McNeill Nancy Meagher Amy Meechan Anna Meechan Catherine Meechan Riana Melillo Robert Moe Benedict Montalbano Bill Murphy David Nass Madelyn Oliveira Deborah Palumbo Stewart Prince Thomas Puskar April Qin Martha Rajaei Eileen Reed Anna Maria Riccio-Man-Patricia Richter Joseph Rossi Diana-Lee Salerno Ben Sammarco Kara Sayre Elizabeth Scharmann Patricia Shoenfelder Alexa Setteducati Mary Jeanne Shaughnessy Regina Sieben Elyse Spinelli Noel Stoll Christina Sundt Margaret Swan Dianne Swenson Ellen Terry Shayla Thompson Nora Thomson Margo Thornton Patricia Thul Michaela Tovan Daniel Tutler Ann Tvaroha

Anna-Marie Van Brunt Gerald Vernon

Nicholas West Lewis Whitaker

Christine Yovnello



(I to r) Coordinator of Volunteers Tracy Shiffman; Volunteers Alex Osnato (3,000 lifetime hours) and Gerry Lingner (3,000 lifetime hours); Public Information Officer Karen Livingstone, and Volunteer Jim Henry (9,000 lifetime hours) at the 2016 Annual Luncheon.







Elaine Weigl

School & Community Groups

Allenwood Elementary School Allied Health Barkalow Middle School Biotechnology High School Brick Township High School Brookdale Community College BSA Troop 926 Catena Elementary Cedar Drive Middle School Christian Brothers Academy Colts Neck High School Community Service Club Colts Neck NIROTC Communications High School Cub Scout Pack 141 Deep Cut Bonsai Society Eagle Scout Troup 333 Forrestdale Middle School Frank Antonides School Freehold Boro High School Freehold Township High School

High Technology High School Holmdel High School Holmdel High School Honor Society Howell High School Howell Middle School North Long Branch High School L'Oreal USA Maple Place Middle School Marine Academy of Science & Techology Marlboro High School Marlboro High School, LEO Club Marlboro Middle School Master Gardener of Middlesex County Master Gardeners of Monmouth County Matawan Aberdeen Regional High School Mater Dei Prep High School

Middlesex County Academy Middletown HS North Key Club Middletown High School North Middletown High School South Monmouth Cares Monmouth Reform Temple Monmouth University Morgan Stanley Mother of Divine Grace School Mount Saint Mary Academy New Egypt Cub Scouts Den I New Egypt Cub Scouts Den 2 Nielsen Group NJ Institute of Technology Ocean Township High School Ranney School Raritan High School Raritan HS Interact Club Red Bank Catholic High School Red Bank Regional High School Richard Stockton College of NI

Rumson Fair Haven Regional High School Rutgers Master Gardeners Rutgers University Saint John Vianney High School Seton Hall Prep Shore Regional High School St. John Vianney High School St. Leo the Great Stony Brook University Thompson Middle School Thorne Middle School Vonage Wall High School Water Watch William R. Satz School Woodbridge High School Woodbridge Middle School





This non-profit, founded in 1991, provides funding for special projects and programs in the parks. Highlights for 2016 include: military history exhibits at Battery Lewis in Hartshorne Woods Park (National Register of Historic Places), a large replacement oak tree at Mount Mitchill, historic attire and artifacts at Walnford and Longstreet Farm, additional equipment for the disc golf course at Wolf Hill, continuing education for Park System staff, and special activities and outings for volunteers, urban youth and young adults with disabilities.

www.friendsofmonmouthcountyparks.com

FOUNDATION



Monmouth Conservation Foundation (MCF), celebrating its 40th year, was founded in 1977 by Michael Huber and Judith Stanley-Coleman. MCF has directly preserved more than 6,500 acres of open space and farmland in Monmouth County. MCF is dedicated to saving open space, creating parks, preserving farmland, protecting wildlife and safeguarding waterways. As a partner in the NJ Keep It Green campaign, MCF continues to advocate for state funding for open space. The Foundation is one of 357 accredited land trusts out of 1.700 nationwide.

www.monmouthconservation.org







Special People United to Ride (SPUR) is a non-profit organization that supports therapeutic horseback riding and equestrian programs at Sunnyside Equestrian Center in Lincroft. In 2016, participation increased by 11% in the SPUR ridership program and 56% in the Equine Environment for Learning program for school groups, due to ongoing community outreach with education professionals, veterans groups, and disability advocates and plenty of positive media coverage. This year also brought many accolades, including winning the Isaac's Perpetual Trophy for 2016 Therapy Horse of the Year (Steady) and a nomination for the 2017 Spinnaker Award for Nonprofit of the Year.

www.spuronline.org

FINANCIAL STATEMENT

2016

Combined Statement of Revenue, Expenses and Fund Balances For Year Ending December 31, 2016

_	Totals	GENERAL	Trust	<u>Cash</u> <u>Donations</u>
BEGINNING FUND BALANCE	\$10,572,033	\$0	\$10,436,897	\$135,135
INCOME				
County Appropriation				
Salaries/Wages	16,695,380	16,695,380		
Other Expense Approp.	1,852,486	1,852,486		
Revenue				
Donations	12,792			12,792
Golf Courses	9,764,297	5,979,784	3,784,512	
Parks	2,919,924	1,454,516	1,465,408	
Monmouth Cove Marina	1,076,082		1,076,082	
Visitor Services	2,902,126		2,902,126	
Open Space Tax	4,159,335			
TOTAL INCOME	\$39,382,422	\$25,982,166	\$9,228,128	\$12,792
EXPENDITURES				
Personnel	19,989,728	17,973,220	2,016,508	
Operations	7,168,355	1,353,197	5,804,635	10,524
General Revenue Returned to Treasurer				
Golf Courses	5,978,791	5,978,791		
Parks	1,455,510	1,455,510		
Open Space Tax (a)	4,159,335			
TOTAL EXPENDITURES	\$38,751,718	\$26,760,717	\$7,821,143	\$10,524
Excess (Deficit) in Revenues	630,703	-778,551	1,406,986	2,269
ENDING FUND BALANCE	\$11,202,736	-\$778,551	\$11,843,883	\$137,404

Capital Cash & Open Space Expenditures: (b)

Site Improvements 4,514,593
Land Acquisition 8,186,218
Line Item Capital - Equipment (additional & replacement) 1,528,175

Total \$14,228,986

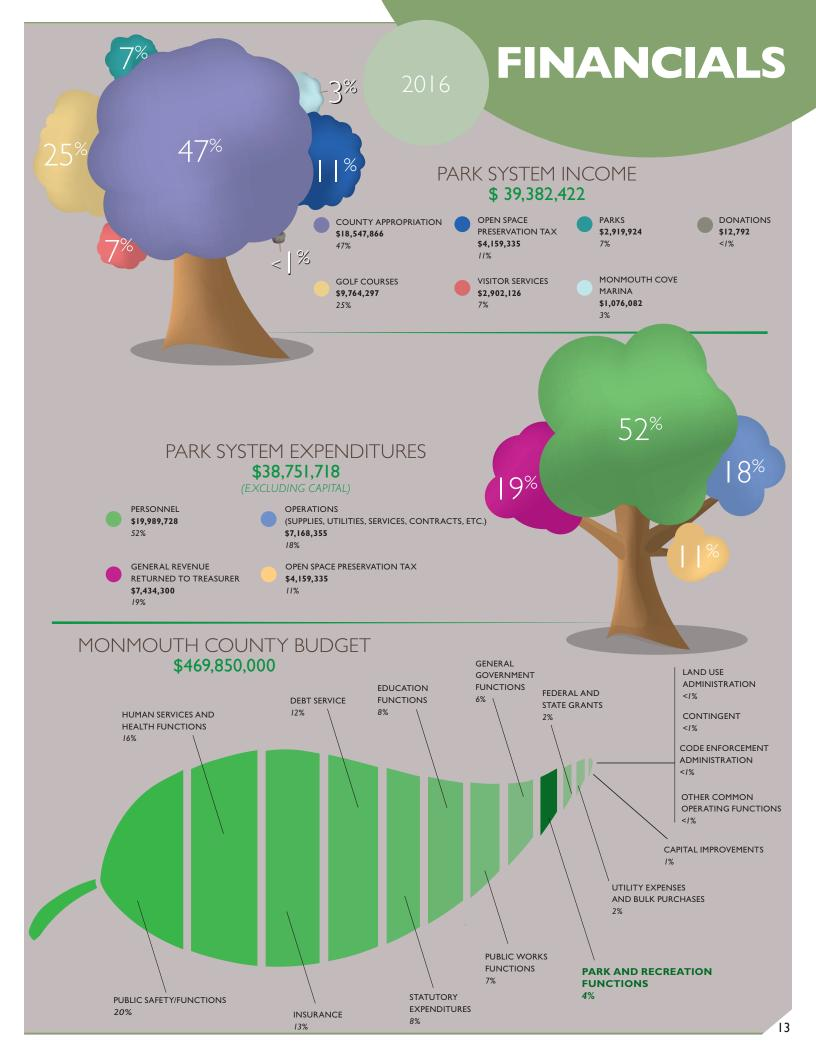
Note:

Capital items listed are not amortized.

Appropriation does not include salary adjustments, fringe benefits, insurance, and legal services.

 $^{^{(}a)}$ Open Space Preservation Tax Offsets maintenance, personnel and other expense appropriation

^(b)Not included in above statement of expenditures



2016

VALUE OF IN-KIND DONATIONS, CONTRIBUTIONS & GRANTS (unaudited)

\$3,315,060.07

Total

Friends of the Park		
9-1 Memorial	\$ 7,993.00	
Battery Lewis	13,090.00	
Deep Cut Gardens	1,267.00	
Employee Training	7,997.00	
Employee Training Environmental Summit	594.00	
	484.00	
Historic Longstreet Farm Holmdel Park	410.00	
	71.00	
Hospitality Manasquan Reservior	386.00	
Marketing	\$0.00	
Public Information	2,500.00	
Seven Presidents Oceanfront Park Thoraboutic Pocragion Assistance	1,582.00	
Therapeutic Recreation Assistance	1,848.00 2,162.00	
Thompson Park	900.00	
Turkey Swamp Park Urban Recreation Assistance	14,614.00	
Volunteer Services		
volunteer Services	828.00	
		\$56,726.00
Land		\$1,794,500.00
Miscellaneous Donated Items		\$350.00
Monmouth Conservation Foundation (MCF)		
Acquisition and Support Services		\$37,500.00
Monmouth University Urban Rec. Camps		\$15,505.00
Special People United to Ride (SPUR)		ų 10 , 0000
Scholarships	\$33,285.00	
In Kind Donations/Equipment & Misc. Items	885.75	
Instructor Training	1,850.00	
•	,	\$36,020.75
Sponsorships - Monmouth County Fair		\$10,000.00
rants		,,
Regional Transportation Alternatives Program Grant		\$700,000.00
roject Cost-Share		
Lustgarten - Crosswicks Creek		\$20,741.00
olunteer Hours ^(a)		
997 volunteers for a total of 23,294 hrs @ \$27.46 /hr		\$639,653.24
ommunity Service Hours ^(a)		
2 individuals for a total 148 hrs @ \$27.46 /hr		\$4,064.08

 $^{^{\}rm (a)} Based$ on Independent Sector Value, 2016

MONMOUTH COUNTY BOARD OF RECREATION COMMISSIONERS

(Standing, left to right)

Park System Secretary-Director James J. Truncer

Commissioner Thomas E. Hennessy Jr.

Commissioner Mark E. Zelina

Commissioner David W. Horsnall

Commissioner Michael G. Harmon

(Seated, left to right)

Commissioner Violeta Peters

Chairman Fred J. Rummel

Freeholder Liaison to the Park System Lillian G. Burry

Vice Chairman Kevin Mandeville

Commissioner Patricia M. Butch

Commissioner Thomas W. Adcock



MONMOUTH COUNTY BOARD OF CHOSEN FREEHOLDERS

(left to right)

Director Thomas A. Arnone
Lillian G. Burry
Gary J. Rich
Deputy Director Serena DiMaso, Esq.
John P. Curley



(Standing, left to right)

Public Information Officer Karen Livingstone Superintendent of Recreation Patricia Conroy Secretary-Director James J. Truncer County Park Superintendent, Golf Michael Janoski County Park Superintendent, Parks Thomas Fobes Director of Development Maria Wojciechowski Assistant Director Andrew J. Spears

(Seated, left to right)

Chief of Land Acquisition and Design Gail Hunton Office Services Manager Barbara Berry Purchasing Agent Stephanie Weise Director of Personnel, Training & Safety Kevin Dunn





Introducing NJ's native fence lizard. Fast and colored for camouflage, this one is male (determined by the bright blue markings on its underside). *Photo by Ian Biazzo*



Headquarters: 805 Newman Springs Road, Lincroft, NJ 07738 732-842-4000

www.MonmouthCountyParks.com



The Nation's First Accredited Park and Recreation Agency



Printed on recycled paper, certified by the Forest Stewardship Council Printed with environmentally-friendly ink

